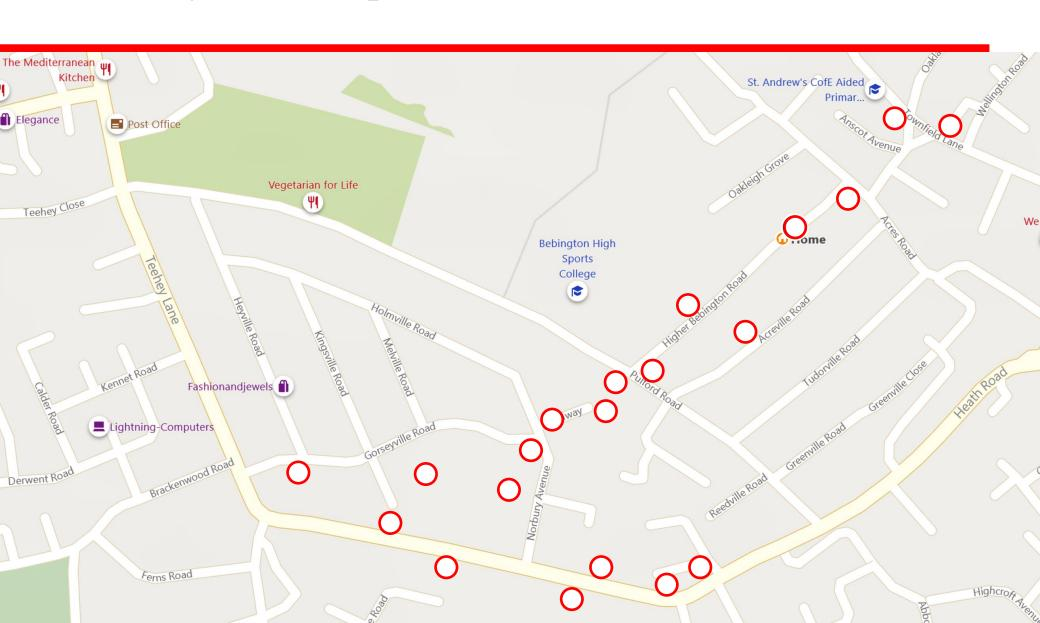
Memory Lane quiz - instructions

- The next slide is a map of Bebington, on which various places are marked.
- The slides after that show pictures taken close to those locations.
- The challenge is to try and work out which places the pictures belong to, using as few of the pictures from each location as possible.
- Some of the places are pretty obscure!
- The answers are given on the last slide.


Memory Lane map



Location A



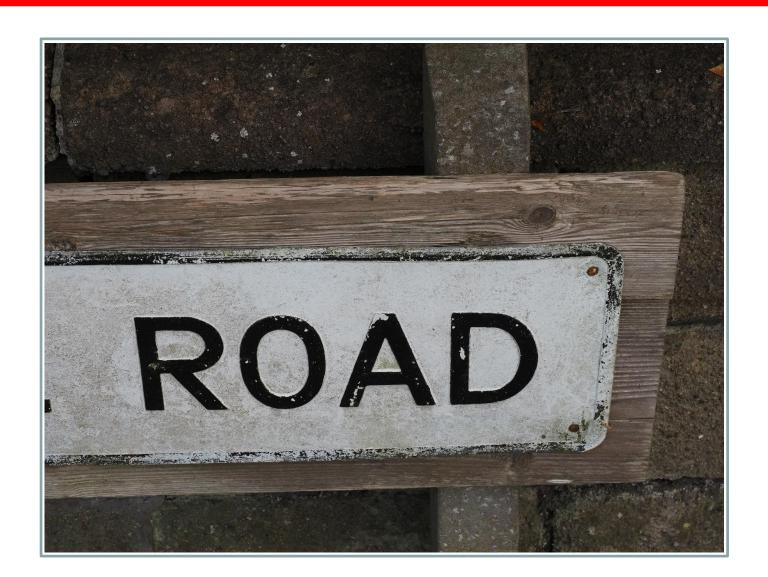
Location A




Location A



Location B



Location B




Location B




Location C




Location C




Location D




Location D




Location D



Location E



Location E



Location E



Location F



Location F



Location G

PRIVATE PROPERTY NO PARKING, NO TURNING NO WAITING CCTV IN OPERATION



Location G




Location G





Location H





Location H












Location J




Location J




Location K



Location K



Location L



Location L




Location M



Location M




Location M




Location N



Location N




Location O



Location O



Location O











Location Q



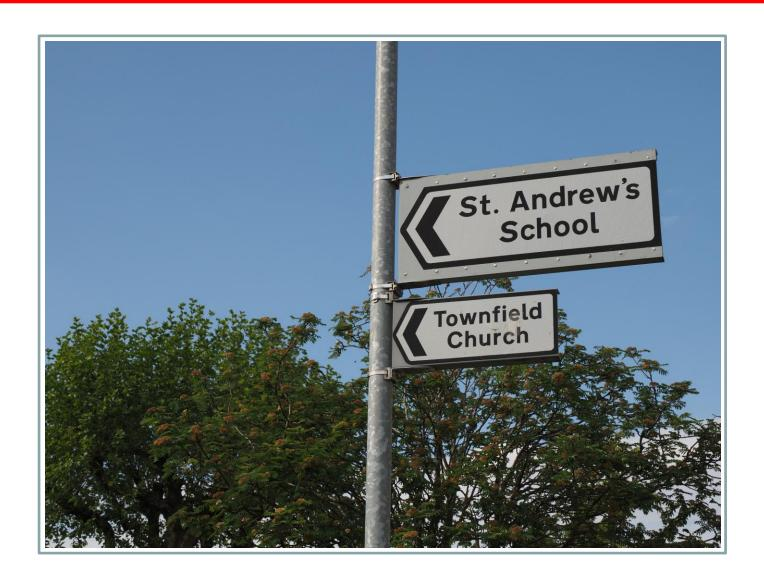
Location Q




Location R




Location R



Location S



Location S



Location S



Location T



Location T



Answers

